PIPAP Walkthrough

https://pipap.sprep.org

Ainsof So'o
Systems Developer and Analyst
SPREP

Key Features

- Improved Look and Feel (launched in the weekend)
- Highlights Richness of PA Resources on home page
- PA Resources by Thematic Areas and Topics
- Embedded with RIS (Country and PA stats WDPA)
- Integrated with existing SPREP Information Systems (GIS, PEIN, News)
- Improved page speeds (CDN)
- Mobile Friendly
- Using Free and Open Source Software Drupal CMS
- Secure https, login required
- Website Monitoring Status Cake
- Website Stats Google Analytics





East updated 05/06/2018



Now



Homepage

- PA spotlight
- Pacific Map with EEZ's (integration with ESIS)
- PA Stats
- Resource highlight
- Projects
- Events
- News
- Partners

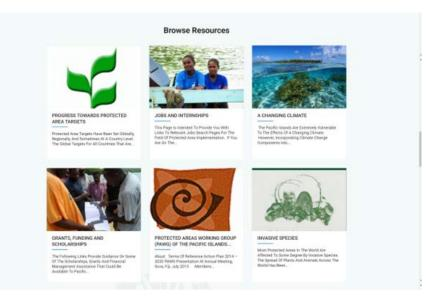
PA Spotlight




Map / PA Stats



Resources




News / What's new



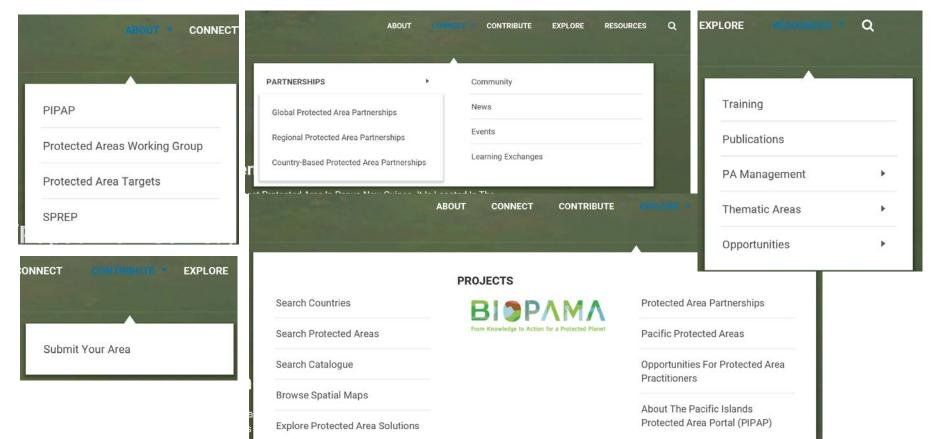
Projects / Partners

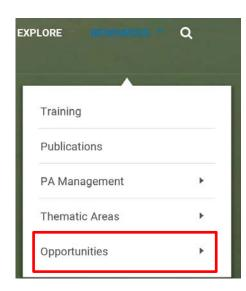


Mobile Friendly



Site Navigation









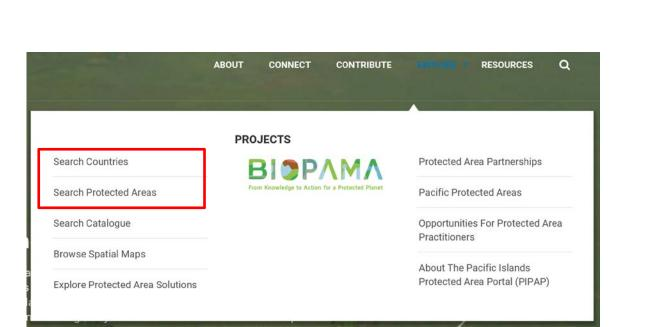
Secretariat of the Pacific Regional Environment Programme

SPREP
Secretariat of the Pacific Regional Environment Programme

SPREP advertises career positions at their base in Apia as well as tender opportunities. There may be positions in other Pacific Island Countries periodically. Visit the vacancies page to view the list of current vacancies and tenders.

Read more

Visit website





Disclaimer: This data is sourced from WDPA. If you find any errors please contact SPREP and we will action it accordingly

GENERAL | PROTECTED AREAS | KEY BIODIVERSITY AREAS | ECOREGIONS | HABITATS | SPECIES | LEGISLATION | REFERENCES

Key protected area stats @

Total number of protected areas: 11 Terrestrial protected area coverage: 6.77% Shortfall to the CBD's 17% terrestrial target: 10.23%

Landlocked country: no Total number of marine protected areas: 0 Marine protected area coverage (0-200 nm): 0.09% Shortfall to the CBD's 10% marine target: 9.92%

Key country indicators @

Key biodiversity links @

Profile#

Convention on Biological Diversity (CBD) Country (includes latest NBSAP and CBD National Report) CBD Programme of Work on Protected Areas (PoWPA)

Action Planif Digital Observatory for Protected Areas (DOPA) Country Data:F

World Database on Protected Areas (WDPA) Country Global Biodiversity Information Facility (GBIF) Country Summary #

BirdLife International Country Profile® NatureServe Country Dashboard #

Other country links @

EC EuropeAid Country Info il EU External Action Country Info@ The World Bank Country Data #

UN Data Country Profile # UNDP Country Profile @ UNEP Country Profile @ FAO Country Profiles CIA World Factbook Country Info # Wikipedia Country Info@



Disclaimer: This data is sourced from WDPA. If you find any errors please contact SPREP and we will action it accordingly

GENERAL | PROTECTED AREAS | KEY BIODIVERSITY AREAS | ECOREGIONS | HABITATS | SPECIES | LEGISLATION | REFERENCES

Designated Protected Areas

IUCN Management Category				Lin	k	
II.				De	Details	
IV				De	Details	
Not Reported				De	etails	
v			1	De	Details	
VI	3 Details					
Protected area name	Status	IUCN management category	Reporte	d area (km²)	Reported marine area (km²)	
Afaga Tele	Designated	Not Reported 1.43		0.51		
Aleipata Marine Protected Area	Designated	VI 50.00		50.00		
Apai Manono-tai	Designated	Not Reported		0.96	0.03	
Apolima-uta (e)	Designated	Not Reported		0.18	0.18	

Not Reported

0.20 0.04

Designated

Asaga

PA details

WDPA ID	IUCN Governance Sub-Type	IUCN Management Category	Management Authority	Management Plan	Protected Area Designation	Status
2559	Federal or national ministry or agency	11	Not Reported	Not Reported	National Park	Designated

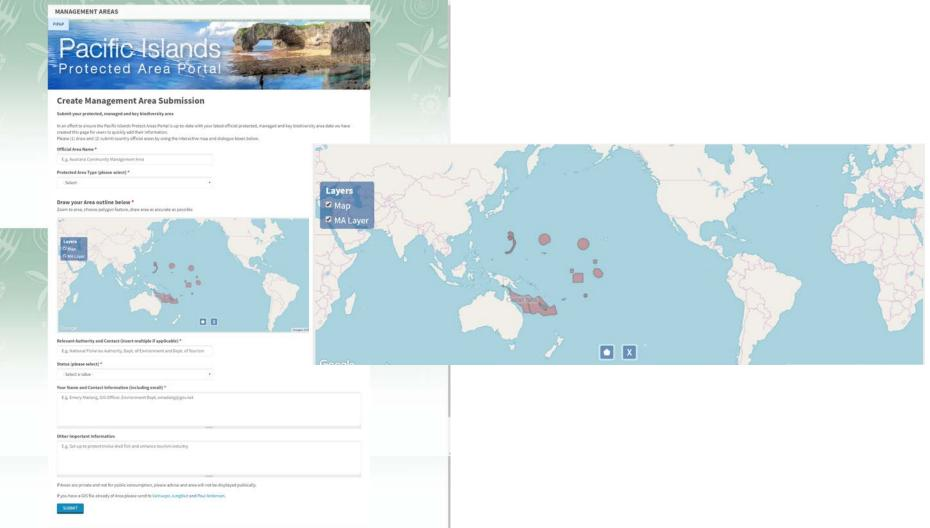


GENERAL | HABITATS | SPECIES | CLIMATE | PRESSURES | MANAGEMENT | REFERENCES

Protected Area Name: O Le Pupu Pu'e

Country: Samoa





Website Stats (last 12 months)



Country 48.17% United States 15,528 5,582 17.32% 2. Australia 1,551 4.81% 3. 🌃 Fiji 1,261 3.91% 4. New Zealand 2.27% 5. Hand United Kingdom 732 6. Samoa 515 1.60% 489 1.52% 7. India 402 1.25% 8. Mel Canada 9. Papua New Guinea 388 1.20%

10. France

Users % Users

372 1.15%